Janice T. Booher, MS

**Director UUJF Climate Resilience Ministry** 

October 31, 2018

JJLBooher@comcast.net





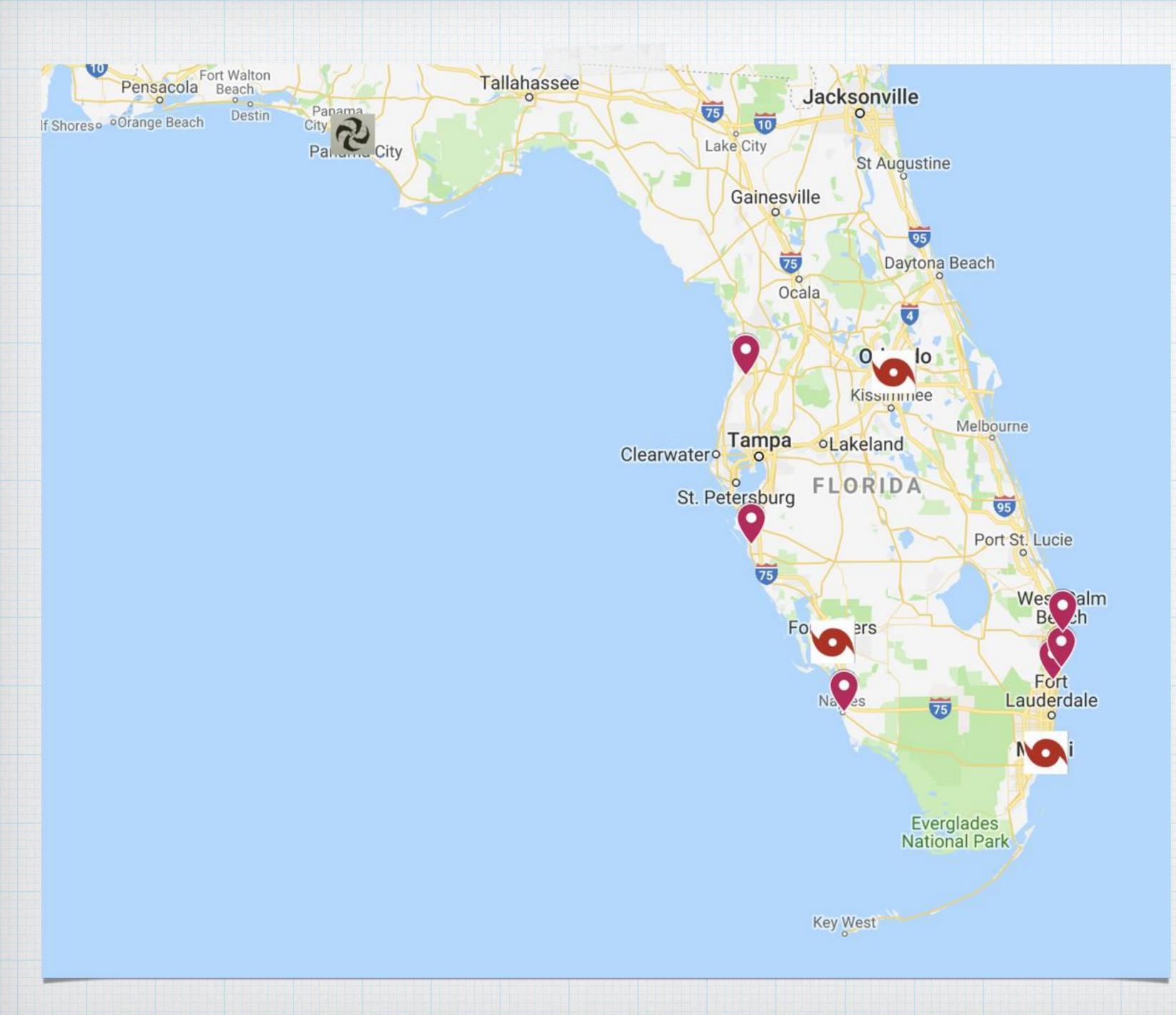
Building Climate Resilience by Building Community

# Citizen Science

ReACT Tool Kit









SEYM

Simplicity, Peace, Integrity, Community, Equality, and Sustainability are our central testimonies: a way of life, in the Light, and a call to action to work for a culture of peace, justice, and care for the Earth. -Southeastern Yearly Meeting of the Religious

Society of Friends



Center for Public Service Communications

NLM/NIH Community Health Mapping Initiative





In Partnership with



### In Cooperation With

New Florida Majority

FIU School of Communication + Journalism

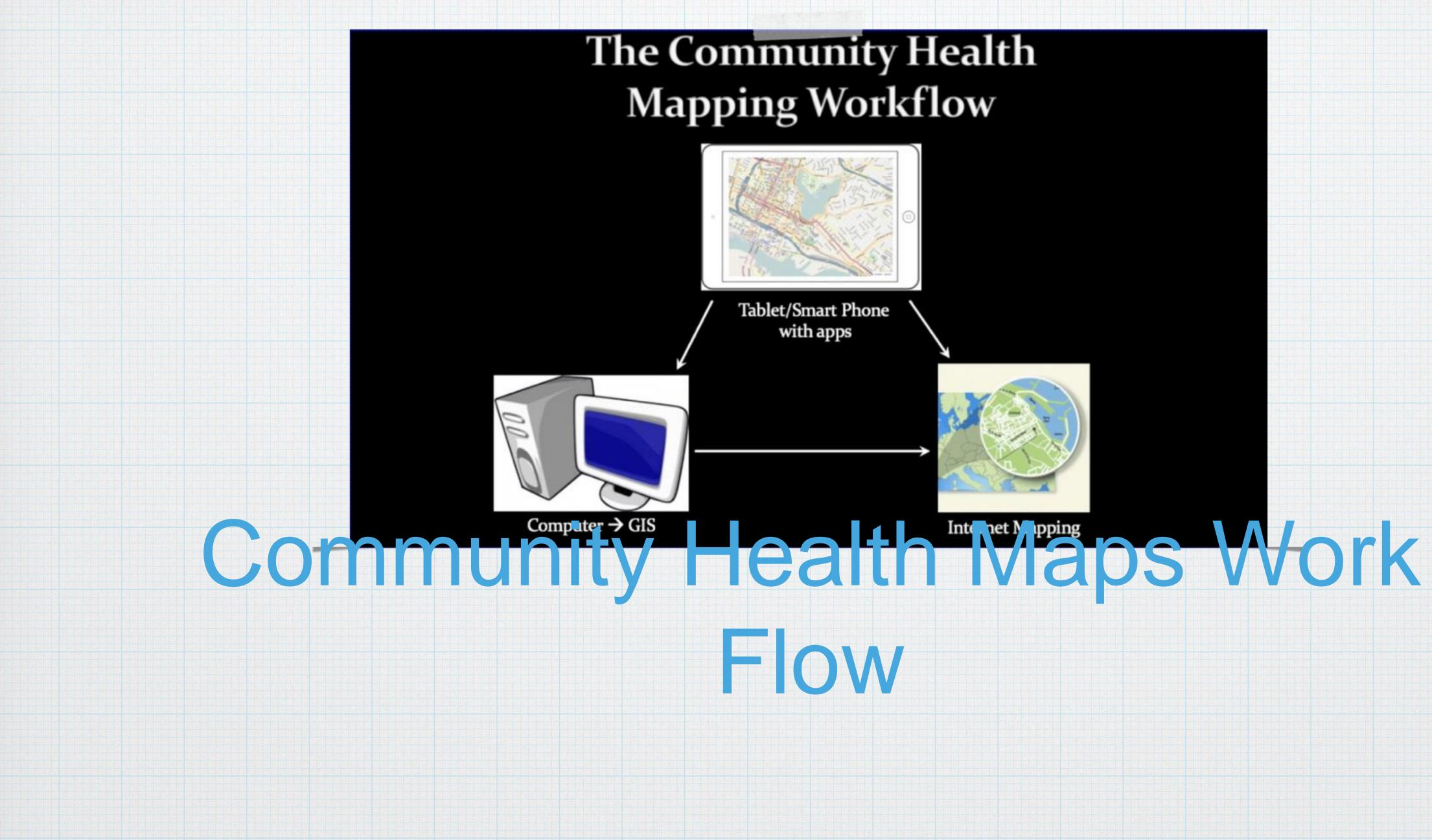
Catalyst Miami

City of Miami

Miami Dade County











### COMMUNITY DEPLOYMENTS Hurricane Damage

See deployments of Fulcrum Community in hurricane affected areas.









### Post Irma & Maria Damage Assessment

A team of engineering faculty with NSF support are conducting damage assessments. Collaborators are from Auburn University, Florida Institute of Technology, Florida International University, University of Florida, University of Notre Dame, & James Cook University

### **View Community**



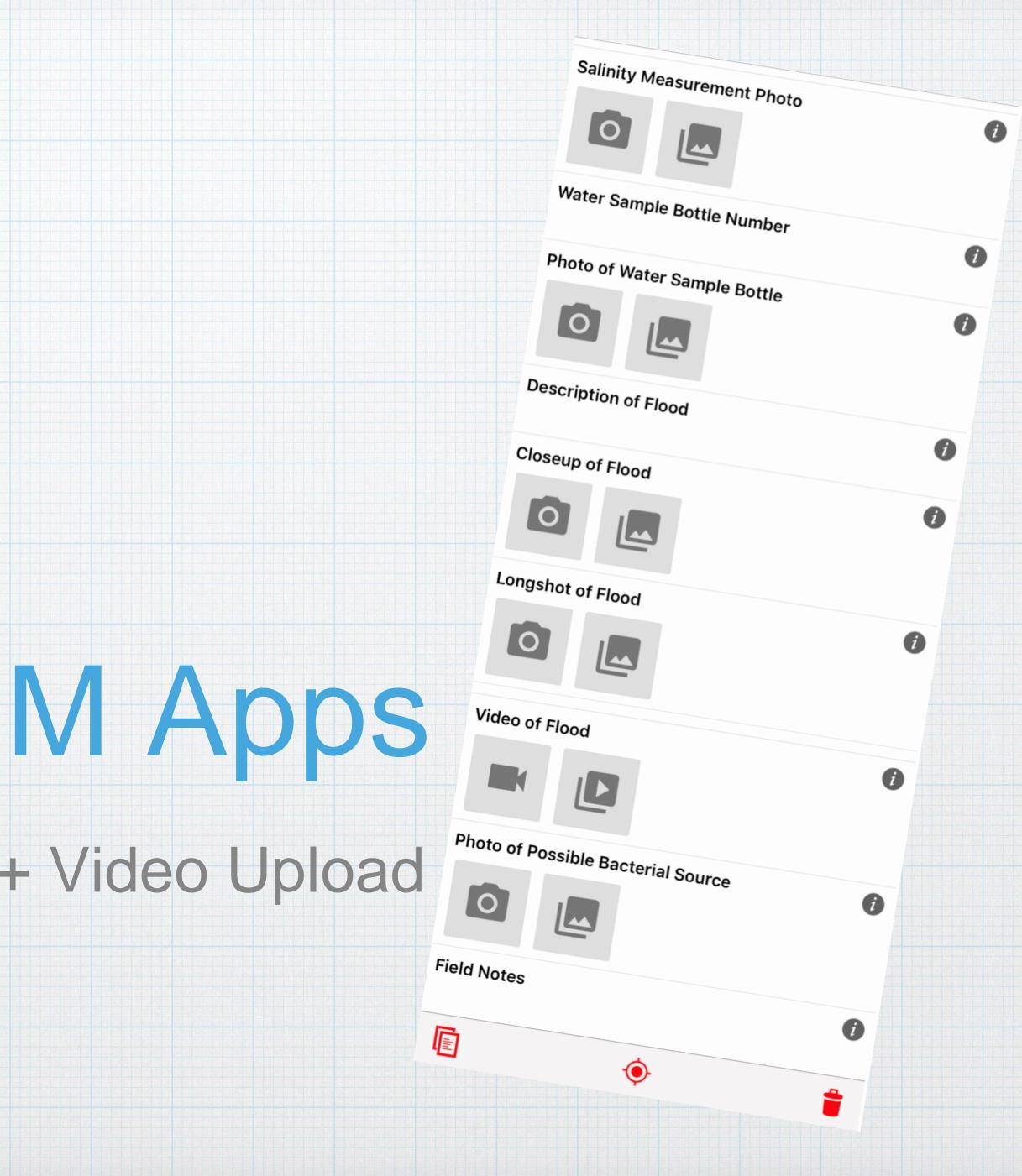
### Harvey Relief

Houston, TX was inundated with more than 50 inches of rain after Hurricane Harvey made landfall Aug. 26 and stalled over the area.

### View Community



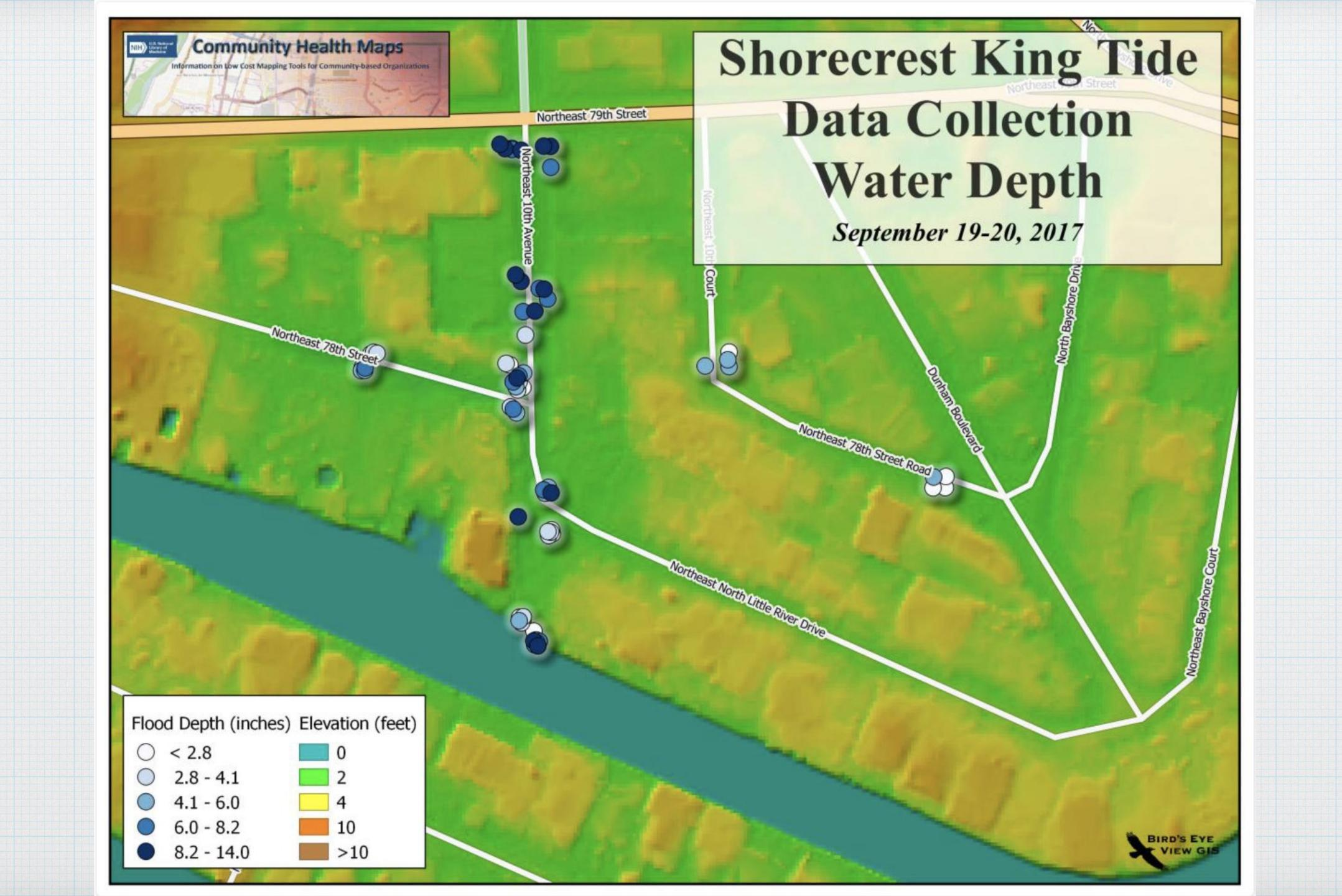
•○○ Verizon ♀ 10:33 PM Cancel King Tide - Shorecrest Oc	1 * ••• t. 7 Save *
Address Name of Group Members	
Water Depth Measurement Units Inches Water Depth Photo Water Depth Photo Salinity Salinity Measurement Units Parts Per Thousand (ppt)	
	FULCRU Unlimited Photos +



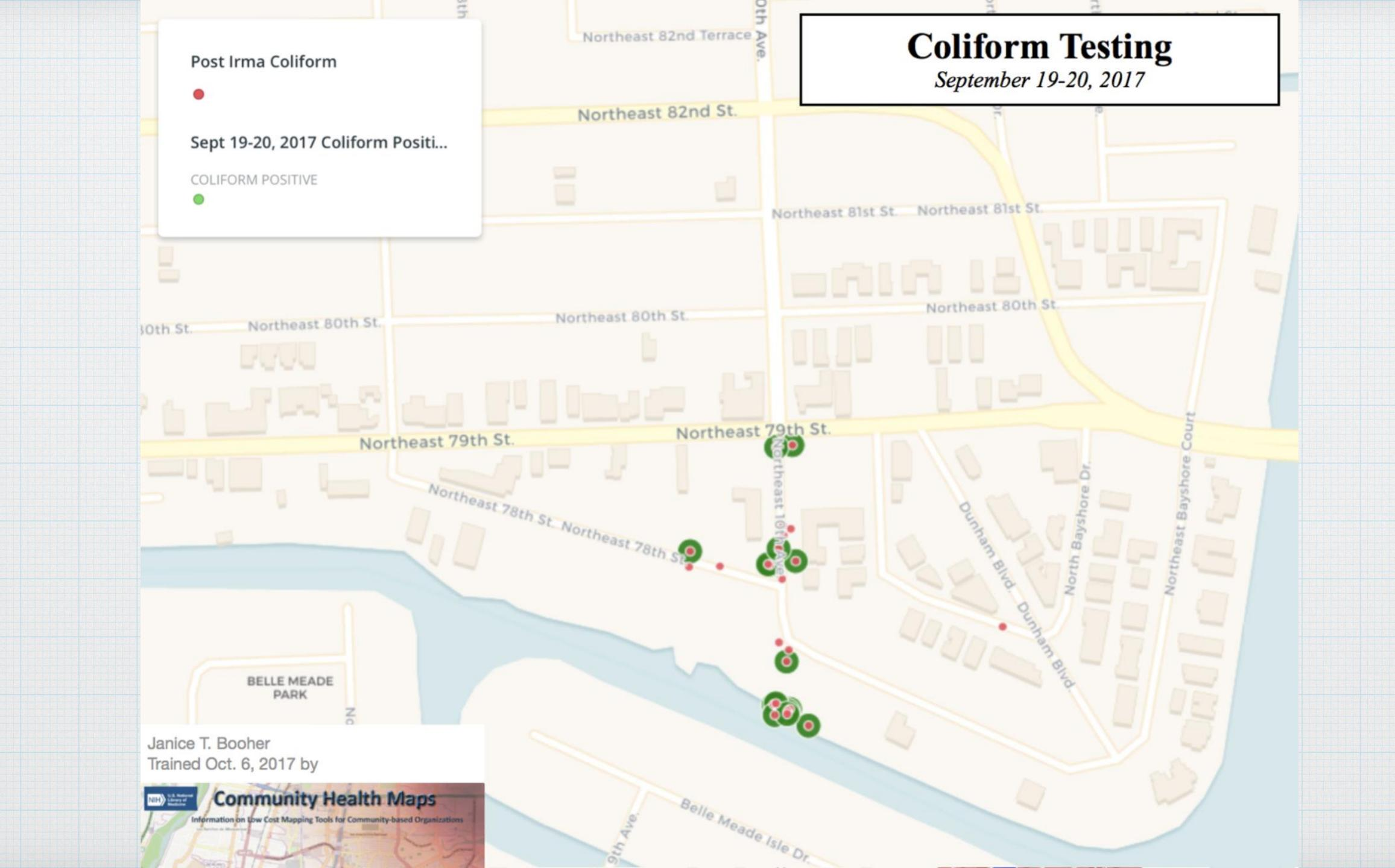





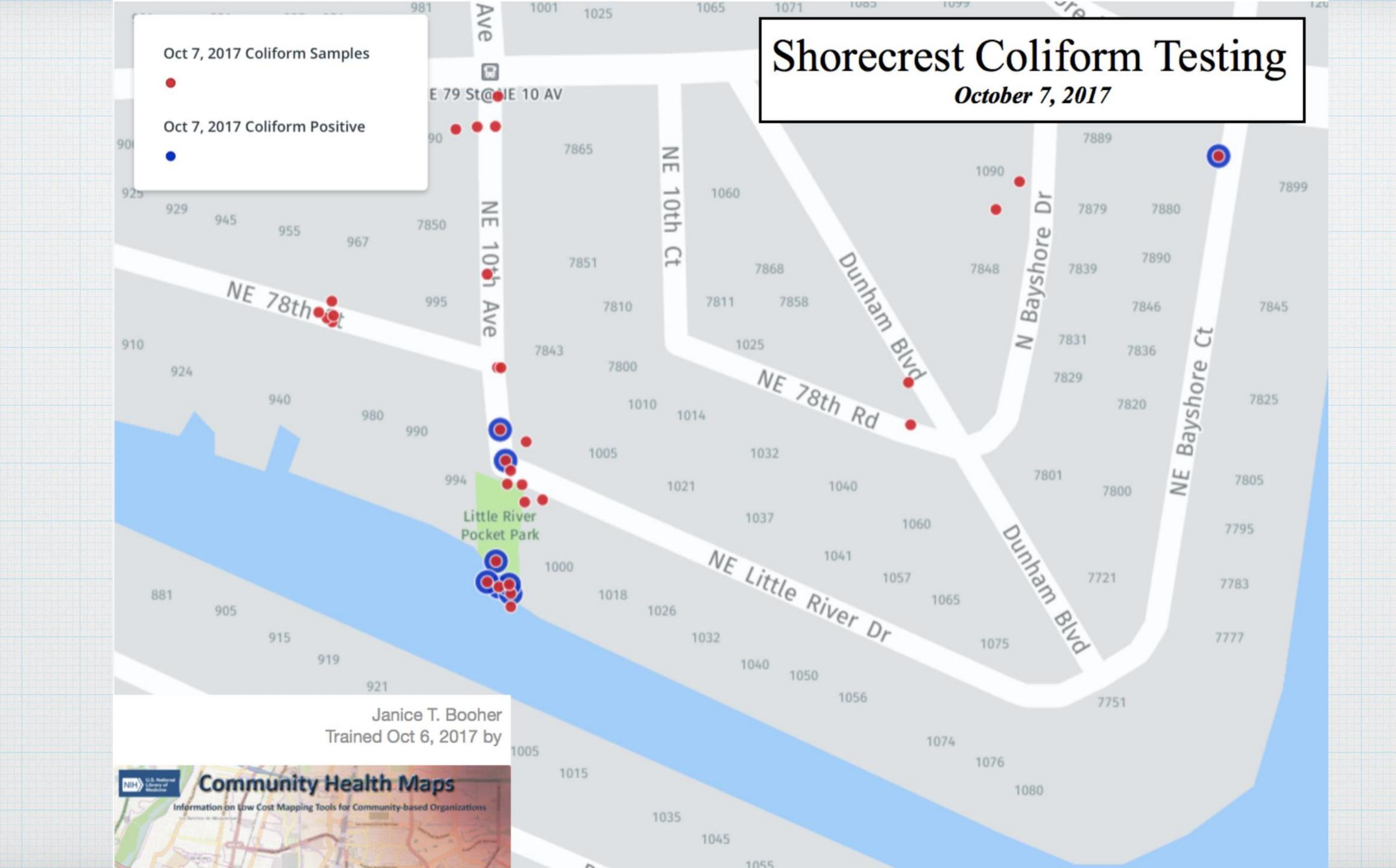





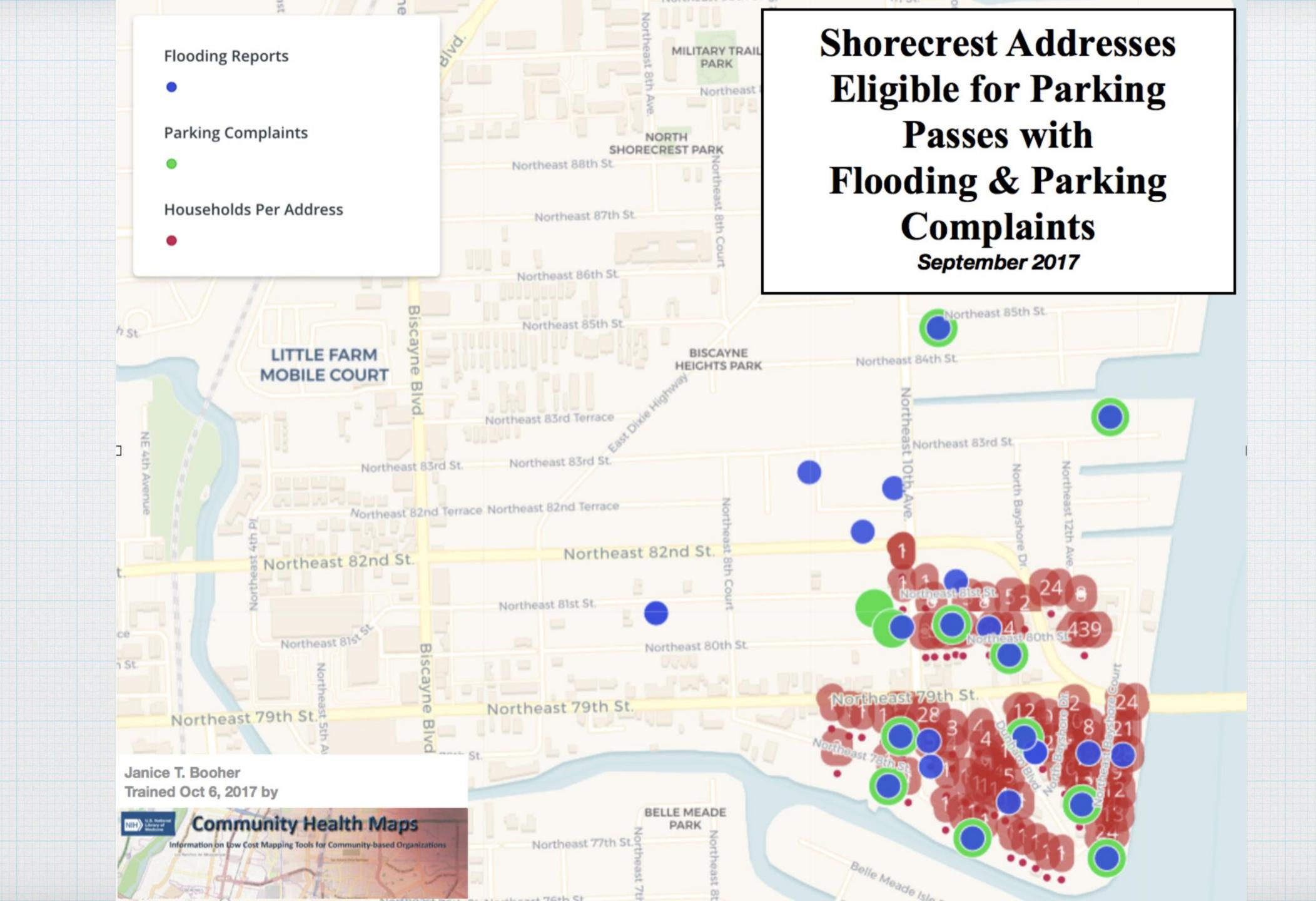
















# King Tide Citizen Science Challendes

### \* Understanding Units

### Interpolation

## \* Labeling Discipline in the Field

## \* Chain of Custody in the Field

## \* Protective Gear in the Field





## NFL Disaster Resilience

- \* Faith Partners (East Bay Baptist Church, Palo Alto Church of Christ, UU Church of Pensacola, UU Church of Tallahassee, UU Fellowship of Bay County, and more...)
- Future Flash
- \* Johnson Brothers Wholesale Meats
- Lead Coalition of Bay County
- League of Women Voters
- Miami Climate Alliance
- Movement 4 Change
- Mutual Aid Disaster Relief
- \* NAACP
- \* Third Wave Volunteers
- UF-IFAS Extension Agents
- \* Unitarian Universalist Justice Florida
- \* And many more...

Initiative

# \* Earth Charter Institute Olacological Activity of the System

Home Forum Groups Maps Resources

User login	Tropical Weather - Michael - News and Information Resources
Username *	Tue, 2018-10-09 00:09 — Kathy Gilbeaux
	AN EXPANDING LIST OF NEWS AND INFORMATION RESOURCES RELATED TO TROPICAL WEATHER - MICHAEL
Password *	CLICK HERE - WJHG - Hurricane Michael Recovery Information - by County
	CLICK HERE - Air Force Personnel Center - HURRICANE MICHAEL RECOVERY EFFORTS
🛧 Log in using OpenID	CLICK HERE - Need help after Hurricane Michael? Want to help? Here's a list
4	CLICK HERE - Free legal assistance available for Florida Hurricane Michael survivors
Create new account	CLICK HERE - FEMA - Debris Removal Guidelines
Request new password	CLICK HERE - Florida Division of Emergency Management (FDEM) - News Archive - 2018
	CLICK HERE - Without power and living in tents: Florida Panhandle struggles after Michael - October 26, 2018
Log in	Country / Region Tags: US - SouthEast
	General Topic Tags: Climate Emergency Management Extreme Weather
Navigation	Problem, Solution, SitRep, or ?: Situation Report
► Blogs	Read more Log in or register to post comments

- Search
- Recent posts
- Calendar



Search

Related inks

We Have / We Need

Anonymous's groups in this site

### Hurricane Preparedness - Information Resources

Thu, 2016-10-06 00:42 --- Kathy Gilbeaux General Topic Tags: Climate Extreme Weather Oceans Visualization Problem, Solution, SitRep, or 7: Situation Report AN EXPANDING LIST OF INFORMATION RESOURCES FOR HURRICANE PREPAREDNESS . . . National Hurricane Center - Active Tropical Cyclones http://www.nhc.noaa.gov/cyclones/

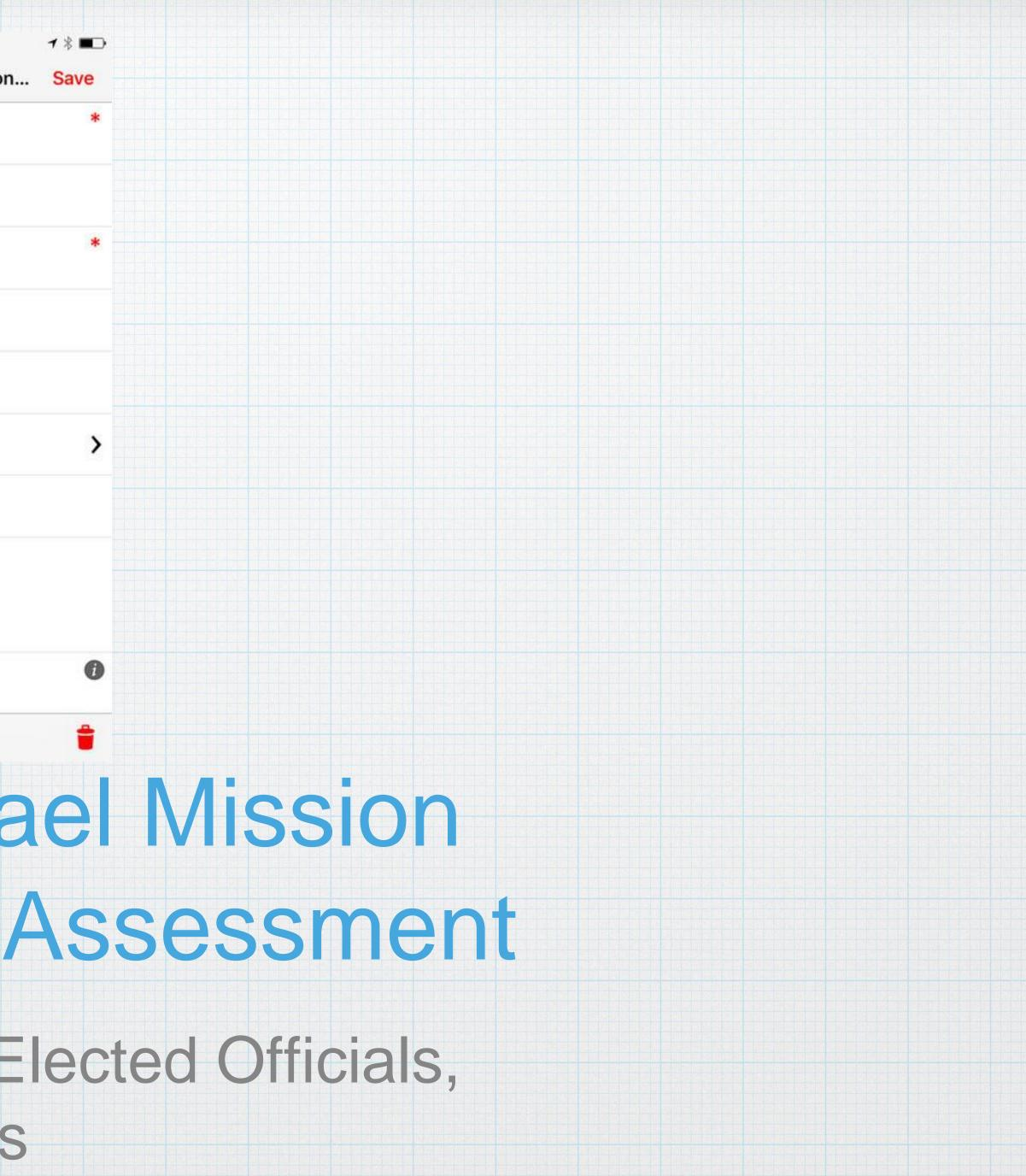
National Hurricane Center - Atlantic 5-Day Graphical Tropical Weather Outlook http://www.nhc.noaa.gov/gtwo.php?basin=atlc&fdays=5

Log in or register to post comments Read more

f 🍑



	●●●○○ Verizon 🗢 3:27 PM
	Cancel Hurricane Michael Mission.
	County
	Community or Neighborhood
	Address
	Date
	Time
	Function Ratings
	Vulnerability Score
	Additional Photos
	Additional Comments
	<b>₽</b>
Hurrico	ne Micha
IIUIIIUa	
Critical C	unotion
Critical F	unction /
Communit	ty Leaders, E
	Pastors



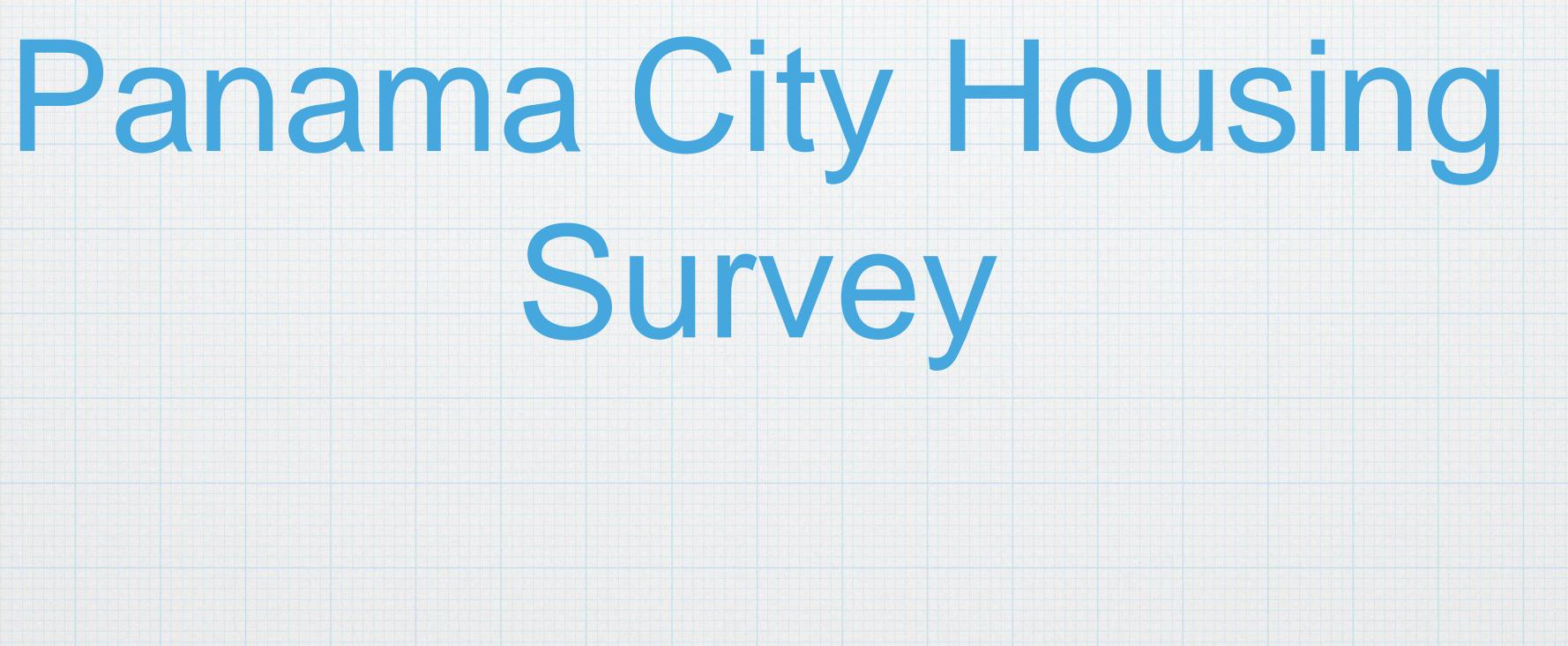


●●●○○ Verizon 중 3:27 PM 1	* =>	●●●○○ Verizon 🗢 3:27 PM
Kenter State And America Contraction Ratings		Kenter Contraction Ratings
1. Water Distribution Infrastructure	0	11. Energy – Lighting and Cooking Infrast
2. Food Security in Disaster Related Events	0	12. Renewable Energy vs. Grid Energy
3. Agricultural Sector Production Scale for Communities	0	13. Education System
4. Housing Safety	0	14. Hygiene and Prevention
5. Environmental Health and Safety	0	15. Communications Systems
6. Health Services	0	16. Sewer / Septic Systems
7. Shelter in Place and Evacuation Systems	0	17. Solid Waste Management
8. Psychosocial Resilience	0	
9. Supply Chains; Logistics	0	
10. Energy Infrastructure – Temperature	0	

### **Mission Critical Functions Assessments**

nction Ratings		
uritu.	0	
urity.	0	
uritu.		
urity	0	
mons Areas Availability	0	
	0	
	0	
litigation and	0	
ation Management	0	
agement	0	
d Governance	0	
	agement d Governance	



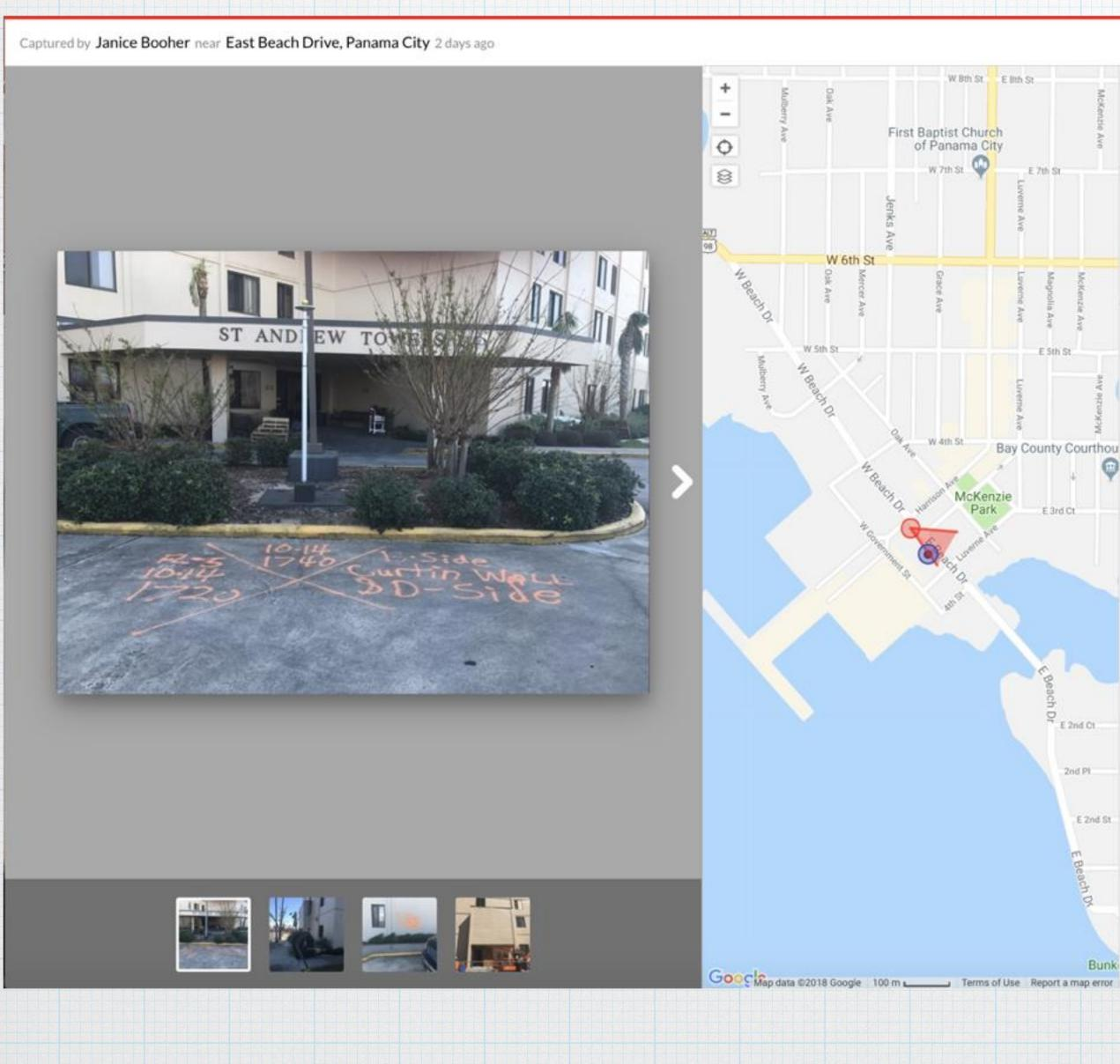




oologic otanica ity 🖓	NLagoon Dr Richard Seltzer Park	A Lower Grand Lagoon	98 pper Grand Lagoon d St. Andrews State Park	W 18th St W 18th St W 11th St W 11th St W 9th St	1000 1000 1000 1000 1000 1000 1000 100	Image: Sherman Are Sherman Are   Image: Sherman Are Shooo   Image: Sherman Are Sherman Are   Image: Sherman Are She	15th Sr Tram Rd 98 22 Calls	Transed Transed away	43 43 Old Bicycle Rd Map data ©2018 Google, INEGI	Hwy 2297
				Building Address	Building Address (sub_thoroughfare)	Building Address (thoroughfare) 👻	Building Address (suite)	Building Address (locality) 🔻	Building Address (sub_admin_area)	Building
= *	24 Harrison Ave Panama City FL 32401 US		Janice Booher	24 Harrison Ave Panama City FL 32401 US	24	Harrison Ave		Panama City	Bay	FL
	206 Everitt Ave Panama City FL 32401 US		Janice Booher	206 Everitt Ave Panama City FL 32401 US	206	Everitt Ave		Panama City	Polk	FL
=-	500 Powell Ave Panama City FL 32401		Janice Booher	500 Powell Ave Panama City FL 32401 US	500	Powell Ave		Panama City	Bay	FL

	<u> </u>	10	state Park							
	Title 🔻	Project 👻 As	signed 🔻 🛛	Building Address	Building Address (sub_thoroughfare) 👻	Building Address (thoroughfare) 🔻	Building Address (suite) 🔻	Building Address (locality) 🔻	Building Address (sub_admin_area) 👻	Building
=	24 Harrison Ave Panama City FL 32401 US	Jar	nice Booher	24 Harrison Ave Panama City FL 32401 US	24	Harrison Ave		Panama City	Bay	FL
= •	206 Everitt Ave Panama City FL 32401 US	Jar	nice Booher	206 Everitt Ave Panama City FL 32401 US	206	Everitt Ave		Panama City	Polk	FL
≡▼	500 Powell Ave Panama City FL 32401 US	Jar	nice Booher	500 Powell Ave Panama City FL 32401 US	500	Powell Ave		Panama City	Bay	FL
≡▼	409 School Ave Panama City FL 32401 US	Jar	nice Booher	409 School Ave Panama City FL 32401 US	409	School Ave		Panama City	Bay	FL
≡▼	146 Everitt Ave. Panama City FL 34201 US	Jar	nice Booher	146 Everitt Ave. Panama City FL 34201 US	146	Everitt Ave.		Panama City	Bay	FL
≡▼	149 N Highway 22A Panama City FL 32404 US	Jar	nice Booher	149 N Highway 22A Panama City FL 32404 US	149	N Highway 22A		Panama City	Bay	FL
≡▼	3207 E 1st Court Panama City FL 32401 US	Jar	nice Booher	3207 E 1st Court Panama City FL 32401 US	3207	E 1st Court		Panama City	Bay	FL







### Share

https://web.fulcrumapp.com/shares/e-

### Download

Original

Large Thumbnail

Date:

Metadata

## E 5th St.

Bay County Courthou 0

9 E 2nd Ct

2nd Pl

E 2nd St

Bunk

E 3rd Ct

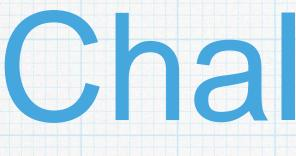


2018-10-27 12:25:22 Apple iPhone 7 Fulcrum iOS 2.17.2 (3478), iOS 10.3.2, Apple, iPhone 7 1080 x 810 (0.9MP) 331 KB 30.153497 -85.662192 70.5m

State of the local division of the local div







### \* Training required before Response

### \* Download Apps before entering disaster zone

### \* Save on site/Synchronize when there are comms

### Without training, very simple apps are needed

Redundancies are necessary in a disaster Zone (FULCRUM Apps + Google Surveys + Paper Surveys)

# Challenges







# 

### **Pre-position Assets**



